

SUCCESSOR AGENCY TO THE REDEVELOPMENT AGENCY OF THE CITY AND COUNTY OF SAN FRANCISCO COMMUNITY FACILITIES DISTRICT NO. 1 (SOUTH BEACH)

CFD TAX ADMINISTRATION REPORT FISCAL YEAR 2023-24

November 1, 2023

Community Facilities District No. 1 CFD Tax Administration Report

TABLE OF CONTENTS

Secti	tion	<u>Page</u>
	Executive Summary	i
I.	Introduction	1
II.	Purpose of Report	2
III.	Special Tax Levy	3
IV.	Taxable Parcels	4
V.	State Reporting Requirements	5
Appe	endix A – Summary of Fiscal Year 2023-24 Special Tax Levy	
Appe	endix B – Fiscal Year 2023-24 Special Tax Levy for Individual Assessor's Parcels	
Appe	endix C – Rate and Method of Apportionment of Special Taxes	
Appe	endix D – Boundary Map of Community Facilities District No. 1	
Appe	endix E – Assessor's Parcel Maps for Fiscal Year 2023-24	

The following summary provides a brief overview of the main points from this report regarding the Redevelopment Agency of the City and County of San Francisco Community Facilities District No. 1 (South Beach) ("CFD No. 1" or "CFD"):

Fiscal Year 2023-24 Special Tax Levy

Number of Taxed Parcels	Total Special Tax Levy
562	\$209,105

For further detail regarding the special tax levy, or special tax rates, please refer to Section III of this report.

Taxable Parcels for Fiscal Year 2023-24

Parent Parcel	New Parcels	Taxable Parcels
3773-005	3773-100A	1
3773-008	3773-200A	1
3773-009	3773-300A	1
3789-026	3789-026	1
3774-002	3774-133 thru -148	16
3789-025	3789-444 thru -509	66
3793-001	3793-006 thru -240	235
3774-002	3774-241 thru -432	241
3774-018 & -024	3774-192 thru -240	241

For more information regarding the taxable property in CFD No. 1, please see Section IV of this report.

I. Introduction

Community Facilities District No. 1

On August 30, 1988, the Redevelopment Agency of the City and County of San Francisco (the "Agency") established CFD No. 1. In a landowner election on the same day, the then-qualified landowner electors within CFD No. 1 authorized the levy of a Mello-Roos special tax to fund certain public facilities and services. The landowners also voted to incur bonded indebtedness, secured by facilities special taxes levied in CFD No. 1 in an amount not to exceed \$5,700,000.

The types of facilities that were funded by facilities special tax revenues included streets, sidewalks, utilities, plazas and a park, and other public infrastructure improvements for the benefit of residents within CFD No. 1. In addition, the CFD is also authorized to fund public services. Proceeds of the services special tax may be used to pay for plantings including trees, shrubs and ground covers, special surfaces, including pavers, turf blocks and textured concrete, plaza lighting, and special street furniture including bollards, benches, planters and seat wells. As of August 1, 2013, all bonds previously outstanding have matured, and the facilities special tax is no longer levied for CFD No. 1.

Pursuant to California legislation enacted in 2011 and 2012, redevelopment agencies in California, including the Agency, were dissolved. The successor to the Agency ("Successor Agency") has succeeded to certain rights of the Agency and is authorized to continue implementing CFD No. 1.

The Mello-Roos Community Facilities Act of 1982

The California State Legislature approved the Mello-Roos Community Facilities Act of 1982 that provides for the levy of a special tax within a defined geographic area, namely a community facilities district, if such a levy is approved by two-thirds of the qualified electors in the area. Community facilities districts can generate funding for a broad range of facilities and eligible services. These services include police protection services, fire protection and suppression services, library services, recreation program services, flood and storm protection services, and maintenance of roads, parks, parkways, and open space. Special taxes can be allocated to property in any reasonable manner other than on an ad valorem basis.

II. PURPOSE OF REPORT

This CFD Tax Administration Report (the "Report") presents findings from research and financial analysis performed by Goodwin Consulting Group, Inc. to determine the fiscal year 2023-24 special tax levy for CFD No. 1. The Report is intended to provide information to interested parties regarding CFD No. 1, including the current financial obligations of the CFD and special taxes to be levied in fiscal year 2023-24.

The Report is organized into the following sections:

- Section III identifies the financial obligations of CFD No. 1 for fiscal year 2023-24.
- **Section IV** summarizes the taxable parcels within the CFD.
- Section V provides a summary of state reporting requirements.

Pursuant to the RMA, which was adopted as an exhibit to the Resolution of Formation for CFD No. 1, the special taxes are apportioned to each parcel of land within CFD No. 1 based upon the proportion each parcel of land has to the total cost of maintenance services. The maximum special taxes for each parcel may be increased annually by the lesser of 5% per annum or the San Francisco/Oakland Consumer Price Index (all urban) for the twelve month period ending in April of each year. Appendix A of this Report contains a full summary of the maximum special tax rates in CFD No. 1.

The percentage of the maximum special tax that will be levied on each parcel in fiscal year 2023-24 is determined by the method of apportionment. For fiscal year 2023-24, the special tax requirement is \$209,105 and is calculated in the table below.

Community Facilities District No. 1 Special Tax Requirement for Fiscal Year 2023-24*

Maintenance Costs	\$347,500
Maintenance Reserves	\$37,136
Administrative Expenses	\$36,695
County Charge for Placing Levy on Tax Roll	\$5,143
10% Contingency	\$38,934
Less: Surplus Funds	(\$256,303)
Special Tax Requirement for Fiscal Year 2023-24	\$209,105

^{*}Totals may not sum due to rounding.

The special tax roll, which identifies the special tax levied against each parcel in CFD No. 1 in fiscal year 2023-24, is provided in Appendix B.

IV. TAXABLE PARCELS

As of June 30, 2023, there are 562 taxable parcels in CFD No. 1. Based on the current assessor's parcels within the CFD, the following table summarizes the taxable property by the parent parcels identified in the RMA:

Community Facilities District No. 1 Taxable Parcels Fiscal Year 2023-24

Parent Parcel	New Parcels	Taxable Parcels
3773-005	3773-100A	1
3773-008	3773-200A	1
3773-009	3773-300A	1
3789-026	3789-026	1
3774-002	3774-133 thru -148	16
3789-025	3789-444 thru -509	66
3793-001	3793-006 thru -240	235
3774-002	3774-241 thru -432	241
3774-018 & -024	3774-192 thru -240	241

Senate Bill No. 165

On September 18, 2000, former Governor Gray Davis signed Senate Bill 165 which enacted the Local Agency Special Tax and Bond Accountability Act. In approving the bill, the Legislature declared that local agencies need to demonstrate to the voters that special taxes and bond proceeds are being spent on the facilities and services for which they were intended. To further this objective, the Legislature added Sections 50075.3 and 53411 to the California Government Code setting forth annual reporting requirements relative to special taxes collected and bonds issued by a local public agency. Pursuant to the Sections 50075.3 and 53411, the "chief fiscal officer" of the public agency will, by January 1, 2002, and at least once a year thereafter, file a report with the City setting forth (i) the amount of special taxes that have been collected and expended; (ii) the status of any project required or authorized to be funded by the special taxes; (iii) if bonds have been issued, the amount of bonds that have been collected and expended; and (iv) if bonds have been issued, the status of any project required or authorized to be funded from bond proceeds.

Assembly Bill No. 1666

On July 25, 2016, Governor Jerry Brown signed Assembly Bill No. 1666, adding Section 53343.2 to the California Government Code ("GC"). The bill enhances the transparency of community facilities districts by requiring that certain reports be accessible on a local agency's web site. Pursuant to Section 53343.2, a local agency that has a web site shall, within seven months after the last day of each fiscal year of the district, display prominently on its web site the following information:

Item (a): A copy of an annual report, if requested, pursuant to GC Section 53343.1. The report required by Section 53343.1 includes CFD budgetary information for the prior fiscal year and is only prepared by a community facilities district at the request of a person who resides in or owns property in the community facilities district. If the annual report has not been requested to be prepared, then a posting to the web site would not be necessary.

Item (b): A copy of the report provided to the California Debt and Investment Advisory Commission ("CDIAC") pursuant to GC Section 53359.5. Under Section 53359.5, local agencies must provide CDIAC with the following: (i) notice of proposed sale of bonds; (ii) annual reports on the fiscal status of bonded districts; and (iii) notice of any failure to pay debt service on bonds, or of any draw on a reserve fund to pay debt service on bonds.

Item (c): A copy of the report provided to the State Controller's Office pursuant to GC Section 12463.2. This section refers to the parcel tax portion of a local agency's Financial Transactions Report that is prepared for the State Controller's Office annually. Note that school districts are not subject to the reporting required by GC Section 12463.2.

Assembly Bill No. 1483

On October 9, 2019, Governor Gavin Newsom signed Assembly Bill No. 1483, adding Section 65940.1 to the California Government Code. The law requires that a city, county, or special district that has an internet website, maintain on its website a current schedule of fees, exactions, and affordability requirements imposed by the public agency on all housing development projects. Pursuant to Section 65940.1, the definition of an exaction includes a special tax levied pursuant to the Mello-Roos Community Facilities Act.

Assembly Bill No. 1483 defines a housing development project as consisting of (a) residential units only; or (b) mixed-use developments consisting of residential and non-residential land uses with at least two-thirds of the square footage designated for residential use; or (c) transitional housing or supportive housing. Assembly Bill No. 1483 also requires a city, county, or special district to update this information on their website within 30 days of any changes made to the information.

APPENDIX A Summary of Fiscal Year 2023-24 Special Tax Levy

3773	Lot(s)	Block	Lot(s)	Identification	Maintenance Tax	Maintenance Tax
- , , -	005					Maintenance Tax
3773		3773	100A	Bayside Village	\$27,466	\$27,466
0,,0	800	3773	200A	Bayside Village	\$38,370	\$38,370
3773	009	3773	300A	Bayside Village	\$34,219	\$34,219
3789	026	3789	026	SBMA	\$45,409	\$45,409
3774	002	3774	133 thru 148	Hillborn-Hoover	\$7,910	\$7,910
3789	025	3789	444 thru 509	Reliance	\$9,438	\$9,438
3793	001	3793	006 thru 240	Embar. Vista	\$8,355	\$8,355
3774	002	3774	241 thru 432	200 Brannan	¢27.020	Ф2 7 020
3774 018	8 & 024	3774	192 thru 240	Brannan Square	\$37,938	\$37,938

Fiscal Year 2023-24 Totals: \$209,105 \$209,105

Goodwin Consulting Group, Inc.

APPENDIX B Fiscal Year 2023-24 Special Tax Levy for Individual Assessor's Parcels

		Square Feet	Maximum	Actual
		of Living	Maintenance	Maintenance
Block	Lot	Space	Special Tax	Special Tax
3773	100A		\$27,466	\$27,466
3773	200A		\$38,370	\$38,370
3773	300A		\$34,219	\$34,219
3774	133	711	\$324	\$324
3774	134	926	\$422	\$422
3774	135	805	\$367	\$367
3774	136	1,005	\$458	\$458
3774	137	1,259	\$574	\$574
3774	138	1,269	\$578	\$578
3774	139	1,179	\$537	\$537
3774	140	1,209	\$551	\$551
3774	140Z	exempt	\$0	\$0
3774	141	1,259	\$574	\$574
3774	142	1,269	\$578	\$578
3774	143	1,179	\$537	\$537
3774	144	612	\$279	\$279
3774	145	1,229	\$560	\$560
3774	146	1,267	\$577	\$577
3774	147	1,468	\$669	\$669
3774	148	717	\$327	\$327
3774	192	919	\$105	\$105
3774	193	915	\$104	\$104
3774	194	838	\$95	\$95
3774	195	770	\$88	\$88
3774	196	762	\$87	\$87
3774	197	770	\$88	\$88
3774	198	1,018	\$116	\$116
3774	199	976	\$111	\$111
3774	200	1,010	\$115	\$115
3774	201	967	\$110	\$110
3774	202	1,029	\$117	\$117
3774	203	870	\$99	\$99
3774	204	745	\$85	\$85
3774	205	838	\$95	\$95
3774	206	770	\$88	\$88
3774	207	462	\$53	\$53
3774	208	770	\$88	\$88
3774	209	1,018	\$116	\$116
3774	210	1,004	\$114	\$114
3774	211	896	\$102	\$102
3774	212	865	\$98	\$98
3774	213	938	\$107	\$107
3774	214	705	\$80	\$80
3774	215	798	\$91	\$91
3774	216	785	\$89	\$89
3774	217	821	\$93	\$93
3774	218	792	\$90	\$90
3774	219	798	\$91	\$91
3774	220	758	\$86	\$86
3774	221	1,005	\$114	\$114
3774	222	860	\$98 \$85	\$98 \$85
3774	223	751		
3774	224	845	\$96	\$96

		Square Feet	Maximum	Actual
Block	Lot	of Living Space	Maintenance Special Tax	Maintenance Special Tax
3774	225	776	\$88	\$88
3774	226	905	\$103	\$103
3774	227	764	\$87	\$87
3774	228	1,017	\$116	\$116
3774	229	1,017	\$115	\$115
3774	230	892	\$101	\$101
3774	231	680	\$77	\$77
3774	232	644	\$73	\$73
3774	233	658	\$75	\$75
3774	234	705	\$80	\$80
3774	235	798	\$91	\$91
3774	236	785	\$89	\$89
3774	237	815	\$93	\$93
3774	238	795	\$90	\$90
3774	239	797	\$91	\$91
3774	240	1,071	\$122	\$122
3774	241	1,194	\$136	\$136
3774	242	1,059	\$120	\$120
3774	243	1,362	\$155	\$155
3774	244	1,362	\$155	\$155
3774	245	1,362	\$155	\$155
3774	246	1,600	\$182	\$182
3774	247	1,625	\$185	\$185
3774	248	1,625	\$185	\$185
3774	249	1,621	\$184	\$184
3774	250	1,621	\$184	\$184
3774	251	1,625	\$185	\$185
3774	252	1,625	\$185	\$185
3774	253	1,617	\$184	\$184
3774 3774	254 255	1,048 1,420	\$119 \$162	\$119 \$162
3774	256	1,050	\$162 \$119	\$162 \$119
3774	257	990	\$119	\$113
3774	258	881	\$100	\$100
3774	259	1,917	\$218	\$218
3774	260	947	\$108	\$108
3774	261	1,863	\$212	\$212
3774	262	882	\$100	\$100
3774	263	871	\$99	\$99
3774	264	881	\$100	\$100
3774	265	870	\$99	\$99
3774	266	883	\$100	\$100
3774	267	2,013	\$229	\$229
3774	268	948	\$108	\$108
3774	269	888	\$101	\$101
3774	270	2,202	\$251	\$251
3774	271	1,532	\$174	\$174
3774	272	1,925	\$219	\$219
3774	273	865	\$98	\$98
3774	274	1,912	\$218	\$218
3774	275	925	\$105	\$105
3774	276	930	\$106	\$106
3774	277	866	\$99	\$99

		Square Feet	Maximum	Actual
	. .	of Living	Maintenance	Maintenance
Block	Lot	Space	Special Tax	Special Tax
3774	278	866	\$99	\$99
3774	279	866	\$99	\$99
3774	280	817	\$93	\$93
3774	281	1,605	\$183	\$183
3774	282	1,613	\$184	\$184
3774	283	1,620	\$184	\$184
3774	284	1,620	\$184	\$184
3774	285	1,620	\$184	\$184
3774	286	1,620	\$184	\$184
3774	287	1,613	\$184	\$184
3774	288	1,151	\$131	\$131
3774	289	1,261	\$143	\$143
3774	290	1,261	\$143	\$143
3774	291	1,261	\$143	\$143
3774	292	1,500	\$171	\$171
3774	293	1,525	\$173	\$174
3774	294	1,525	\$173	\$174
3774	295	1,520	\$173	\$173
3774	296	1,520	\$173	\$173
3774	297	1,525	\$173	\$174
3774	298	1,525	\$173	\$174
3774	299	1,517	\$173	\$173
3774	300	1,048	\$119	\$119
3774	301	732	\$83	\$83
3774	302	796	\$91	\$91
3774	303	1,050	\$119	\$119
3774	304	1,100	\$125	\$125
3774	305	850	\$97	\$97
3774	306	2,141	\$244	\$244
3774	307	907	\$103	\$103
3774	308	1,863	\$212	\$212
3774	309	850	\$97	\$97
3774	310	783	\$89	\$89
3774	311	2,042	\$232	\$232
3774	312	782	\$89	\$89
3774	313	1,939	\$221	\$221
3774	314	2,107	\$240	\$240
3774	315	826	\$94	\$94
3774	316	1,914	\$218	\$218
3774	317	825	\$94	\$94
3774	318	1,907	\$217	\$217
3774	319	2,391	\$272	\$272
3774	320	1,366	\$155	\$155
3774	321	1,892	\$215	\$215
3774	322	1,978	\$225	\$225
3774	323	2,006	\$228	\$228
3774	324	1,825	\$208	\$208
3774	325	2,000	\$228	\$228
3774	326	1,940	\$221	\$221
3774	327	1,565	\$178	\$178
3774	328	1,515	\$172	\$172
3774	329	1,522	\$173	\$173
3774	330	1,522	\$173	\$173

		Square Feet	Maximum	Actual
Dlask	T4	of Living	Maintenance	Maintenance
Block	Lot	Space	Special Tax	Special Tax
3774	331	1,522	\$173	\$173
3774	332	1,522	\$173	\$173
3774	333	1,515	\$172	\$172
3774	334	1,151	\$131	\$131
3774 3774	335	1,261	\$143 \$143	\$143 \$143
3774	337	1,261 1,261	\$143	\$143
3774	338	1,500	\$171	\$171
3774	339	1,525	\$173	\$174
3774	340	1,525	\$173	\$174
3774	341	1,520	\$173	\$173
3774	342	1,520	\$173	\$173
3774	343	1,525	\$173	\$174
3774	344	1,525	\$173	\$174
3774	345	1,517	\$173	\$173
3774	346	1,048	\$119	\$119
3774	347	732	\$83	\$83
3774	348	796	\$91	\$91
3774	349	1,050	\$119	\$119
3774	350	851	\$97	\$97
3774	351	850	\$97	\$97
3774	352	1,934	\$220	\$220
3774	353	2,097	\$239	\$239
3774	354	1,863	\$212	\$212
3774	355	2,042	\$232	\$232
3774 3774	356 357	783 1,939	\$89 \$221	\$89 \$221
3774	358	782	\$89	\$89
3774	359	1,962	\$223	\$223
3774	360	2,107	\$240	\$240
3774	361	2,391	\$272	\$272
3774	362	1,914	\$218	\$218
3774	363	1,892	\$215	\$215
3774	364	1,907	\$217	\$217
3774	365	1,978	\$225	\$225
3774	366	1,366	\$155	\$155
3774	367	2,006	\$228	\$228
3774	368	1,825	\$208	\$208
3774	369	2,000	\$228	\$228
3774	370	3,047	\$347	\$347
3774	371	2,051	\$233	\$233
3774	372	1,522	\$173	\$173
3774	373	1,522	\$173	\$173
3774 3774	374 375	1,522 1,522	\$173 \$173	\$173 \$173
3774	376	1,515	\$173 \$172	\$173
3774	377	1,151	\$172	\$172
3774	378	1,261	\$143	\$143
3774	379	1,261	\$143	\$143
3774	380	1,261	\$143	\$143
3774	381	1,500	\$171	\$171
3774	382	1,525	\$173	\$174
3774	383	1,525	\$173	\$174

		Square Feet	Maximum	Actual
		of Living	Maintenance	Maintenance
Block	Lot	Space	Special Tax	Special Tax
3774	384	1,520	\$173	\$173
3774	385	1,520	\$173	\$173
3774	386	1,525	\$173	\$174
3774	387	1,525	\$173	\$174
3774	388	1,517	\$173	\$173
3774	389	1,048	\$119	\$119
3774	390	902	\$103	\$103
3774	391	990	\$113	\$113
3774	392	1,050	\$119	\$119
3774	393	1,050	\$119	\$119
3774	394	988	\$112	\$112
3774	395	1,787	\$203	\$203
3774	396	1,949	\$222	\$222
3774	397	1,863	\$212	\$212
3774	398	1,928	\$219	\$219
3774	399	977	\$111	\$111
3774	400	1,939	\$221	\$221
3774	401	976	\$111	\$111
3774	402	1,962	\$223	\$223
3774	403	2,107	\$240	\$240
3774	404	2,391	\$272	\$272
3774	405	1,914	\$218	\$218
3774	406	1,892	\$215	\$215
3774	407	1,907	\$217	\$217
3774	408	1,926	\$219	\$219
3774	409	1,366	\$155	\$155
3774	410	1,831	\$208	\$208
3774	411	1,754	\$200	\$200
3774	412	1,820	\$207	\$207
3774	413	2,903	\$330	\$330
3774	414	2,025	\$230	\$230
3774	415	1,521	\$173	\$173
3774	416	1,521	\$173	\$173
3774	417	1,521	\$173	\$173
3774	418	1,521	\$173	\$173
3774	419	1,514	\$172	\$172
3774	420	1,991	\$227	\$227
3774	421	1,554	\$177	\$177
3774	422	1,848	\$210	\$210
3774	423	1,123	\$128	\$128
3774	424	2,273	\$259	\$259
3774	425	1,125	\$128	\$128
3774	426	1,306	\$149	\$149
3774	427	2,627	\$299	\$299
3774	428	2,850	\$324	\$324
3774	429	2,793	\$318	\$318
3774	430	3,380	\$385	\$385
3774	431	1,523	\$173	\$173
3774	432	1,752	\$199	\$199
3789	026	1 407	\$45,409	\$45,409
3789	444	1,497	\$143	\$143
3789	445	1,809	\$173	\$173
3789	446	1,441	\$138	\$138

		Square Feet	Maximum	Actual
Dlook	T4	of Living	Maintenance	Maintenance
Block	Lot	Space	Special Tax	Special Tax
3789	447	1,560	\$149	\$149
3789	448	1,554	\$148	\$148
3789	449	1,554	\$148	\$148
3789	450	1,554	\$148	\$148
3789	451	1,554	\$148	\$148
3789	452	1,554	\$148	\$148
3789	453	1,560	\$149	\$149
3789	454	1,554	\$148	\$148
3789	455	1,885	\$180	\$180
3789	456	1,619	\$155	\$155
3789	457	1,577	\$151	\$151
3789	458	1,565	\$150	\$150
3789	459	1,572	\$150	\$150
3789	460	1,565	\$150	\$150
3789	461	1,572	\$150	\$150
3789	462	1,565	\$150	\$150
3789	463	1,572	\$150	\$150
3789	464	1,577	\$151	\$151
3789	465	1,732	\$165	\$166
3789	466	1,298	\$124	\$124
3789	467	1,619	\$155	\$155
3789	468	1,577	\$151	\$151
3789	469	1,565	\$150	\$150
3789 3789	470	1,572	\$150	\$150
	471	1,565	\$150	\$150
3789 3789	472 473	1,572 1,565	\$150 \$150	\$150 \$150
3789	474			
3789	474	1,572 1,577	\$150 \$151	\$150 \$151
3789	476		\$151 \$165	\$166
	477	1,732	\$163 \$140	
3789 3789	477	1,466 1,211	\$140 \$116	\$140 \$116
3789	478	1,397	\$133	\$133
3789	480	1,400	\$133 \$134	\$134
3789	481	1,410	\$135 \$135	\$135
3789	482	1,410	\$135 \$135	\$135
3789	483	1,410	\$135 \$135	\$135
3789	484	1,410	\$135	\$135
3789	485	1,397	\$133	\$133
3789	486	1,410	\$135	\$135
3789	487	1,693	\$162	\$162
3789	488	1,684	\$161	\$161
3789	489	1,450	\$139	\$139
3789	490	1,259	\$120	\$120
3789	491	1,251	\$120	\$120
3789	492	1,456	\$139	\$139
3789	493	1,456	\$139	\$139
3789	494	1,259	\$120	\$120
3789	495	1,251	\$120	\$120
3789	496	1,430	\$137	\$137
3789	497	1,435	\$137	\$137
3789	498	1,591	\$152	\$152
3789	499	1,591	\$152	\$152
		<i>j</i>	*	Ţ-J -

		Square Feet	Maximum	Actual
		of Living	Maintenance	Maintenance
Block	Lot	Space	Special Tax	Special Tax
3789	500	1,450	\$139	\$139
3789	501	1,259	\$120	\$120
3789	502	1,251	\$120	\$120
3789	503	1,456	\$139	\$139
3789	504	1,456	\$139	\$139
3789	505	1,259	\$120	\$120
3789	506	1,251	\$120	\$120
3789	507	1,430	\$137	\$137
3789	508	1,437	\$137	\$137
3789	509	1,591	\$152	\$152
3793	006	1,447	\$43	\$43
3793	007	1,402	\$42	\$42
3793	008	1,348	\$40	\$40
3793	009	1,425	\$43	\$43
3793	010	1,958	\$59	\$59
3793	011	1,293	\$39	\$39
3793	012	1,444	\$43	\$43
3793	013	1,194	\$36	\$36
3793	014	1,305	\$39	\$39
3793	015	1,335	\$40	\$40
3793	016	1,110	\$33	\$33
3793	017	1,336	\$40	\$40
3793	018	1,362	\$41	\$41
3793	019	1,336	\$40	\$40
3793	020	1,362	\$41	\$41
3793	021	1,255	\$38	\$38
3793	022	4,510	\$135	\$135
3793	023	1,234	\$37	\$37
3793	024	1,325	\$40	\$40
3793	025	1,377	\$41	\$41
3793	026	1,325	\$40	\$40
3793	027	1,377	\$41	\$41
3793	028	1,504	\$45	\$45
3793	029	1,404	\$42	\$42
3793	030	1,374	\$41	\$41
3793	031	1,435	\$43	\$43
3793	032	1,384	\$41	\$41
3793	033	1,451	\$43	\$43
3793	034	1,092	\$33	\$33
3793	035	1,175	\$35	\$35
3793	036	1,080	\$32	\$32
3793 3793	037	1,098	\$33 \$33	\$33 \$33
3793		1,116		
3793	039	1,146 1,139	\$34 \$34	\$34 \$34
3793	040	1,059	\$34	\$32
3793	041	1,242	\$32	\$37
	042			
3793 3793	043	1,141 1,302	\$34 \$39	\$34 \$39
3793	044	1,156	\$39	\$35
3793	045	1,127	\$33	\$34
3793	047	1,227	\$37	\$37
3793	048	1,163	\$35	\$35
2,,,,	0	-,	400	455

		Square Feet of Living	Maximum Maintenance	Actual Maintenance
Block	Lot	Space	Special Tax	Special Tax
3793	049	1,116	\$33	\$33
3793	050	1,115	\$33	\$33
3793	051	1,094	\$33	\$33
3793	052	1,089	\$33	\$33
3793	053	1,133	\$34	\$34
3793	054	1,106	\$33	\$33
3793	055	1,452	\$43	\$43
3793	056	1,255	\$38	\$38
3793	057	1,092	\$33	\$33
3793	058	1,175	\$35	\$35
3793	059	1,080	\$32	\$32
3793	060	925	\$28	\$28
3793	061	1,098	\$33	\$33
3793	062	1,116	\$33	\$33
3793	063	1,146	\$34	\$34
3793	064	1,139	\$34	\$34
3793	065	1,059	\$32	\$32
3793	066	1,242	\$37	\$37
3793	067	1,141	\$34	\$34
3793	068	1,302	\$39	\$39
3793	069	1,156	\$35	\$35
3793	070	1,127	\$34	\$34
3793	071	1,227	\$37	\$37
3793 3793	072 073	1,163	\$35 \$33	\$35
3793	073	1,116 1,115	\$33	\$33 \$33
3793	075	1,094	\$33	\$33
3793	076	1,089	\$33	\$33
3793	077	921	\$28	\$28
3793	078	1,133	\$34	\$34
3793	079	1,106	\$33	\$33
3793	080	1,234	\$37	\$37
3793	081	1,255	\$38	\$38
3793	082	1,092	\$33	\$33
3793	083	1,175	\$35	\$35
3793	084	1,080	\$32	\$32
3793	085	925	\$28	\$28
3793	086	1,098	\$33	\$33
3793	087	1,116	\$33	\$33
3793	088	1,146	\$34	\$34
3793	089	1,139	\$34	\$34
3793	090	1,059	\$32	\$32
3793	091	1,242	\$37	\$37
3793	092	1,141	\$34	\$34
3793	093	1,302	\$39	\$39
3793	094	1,156	\$35	\$35
3793	095	1,127	\$34	\$34
3793	096	1,227	\$37	\$37
3793	097	1,163	\$35	\$35
3793 3793	098	1,116 1,115	\$33 \$33	\$33 \$33
3793	100	1,094	\$33	\$33
3793	101	1,089	\$33	\$33
3193	101	1,009	φυσ	φ33

		Square Feet	Maximum	Actual
		of Living	Maintenance	Maintenance
Block	Lot	Space	Special Tax	Special Tax
3793	102	921	\$28	\$28
3793	103	1,133	\$34	\$34
3793	104	1,106	\$33	\$33
3793	105	1,234	\$37	\$37
3793	106	1,255	\$38	\$38
3793	107	1,092	\$33	\$33
3793	108	1,175	\$35	\$35
3793	109	1,080	\$32	\$32
3793	110	925	\$28	\$28
3793	111	1,098	\$33	\$33
3793	112	1,116	\$33	\$33
3793	113	1,146	\$34	\$34
3793	114	1,139	\$34	\$34
3793	115	1,059	\$32	\$32
3793	116	1,242	\$37	\$37
3793	117	1,141	\$34	\$34
3793	118	1,302	\$39	\$39
3793	119	1,156	\$35	\$35
3793	120	1,127	\$34	\$34
3793	121	1,227	\$37	\$37
3793	122	1,163	\$35	\$35
3793	123	1,116	\$33	\$33
3793	124	1,115	\$33	\$33
3793	125	1,094	\$33	\$33
3793	126	1,089	\$33	\$33
3793	127	921	\$28	\$28
3793	128	1,133	\$34	\$34
3793	129	1,106	\$33	\$33
3793	130	1,234	\$37	\$37
3793	131	1,255	\$38	\$38
3793	132	1,092	\$33	\$33
3793	133	1,175	\$35	\$35
3793	134	1,080	\$32	\$32
3793	135	925	\$28	\$28
3793	136	1,098	\$33	\$33
3793	137	1,116	\$33	\$33
3793	138	1,146	\$34	\$34
3793	139	1,139	\$34	\$34
3793	140	1,059	\$32	\$32
3793	141	1,242	\$37	\$37
3793	142	1,141	\$34	\$34
3793	143	1,302	\$39	\$39
3793	144	1,156	\$35	\$35
3793	145	1,127	\$34	\$34
3793	146	1,227	\$37	\$37
3793	147	1,163	\$35	\$35
3793	148	1,116	\$33	\$33
3793	149	1,115	\$33	\$33
3793	150	1,094	\$33	\$33
3793	151	1,089	\$33	\$33
3793	152	921	\$28	\$28 \$24
3793	153	1,133	\$34	\$34
3793	154	1,106	\$33	\$33

		Square Feet of Living	Maximum Maintenance	Actual Maintenance
Block	Lot	Space	Special Tax	Special Tax
3793	155	1,234	\$37	\$37
3793	156	1,111	\$33	\$33
3793	157	1,369	\$41	\$41
3793	158	1,098	\$33	\$33
3793	159	1,116	\$33	\$33
3793	160	1,146	\$34	\$34
3793	161	1,139	\$34	\$34
3793	162	1,059	\$32	\$32
3793	163	1,242	\$37	\$37
3793	164	1,141	\$34	\$34
3793	165	1,302	\$39	\$39
3793	166	1,156	\$35	\$35
3793	167	1,127	\$34	\$34
3793	168	1,227	\$37	\$37
3793	169	1,163	\$35	\$35
3793	170	1,116	\$33	\$33
3793	171	1,115	\$33	\$33
3793	172	1,094	\$33	\$33
3793	173	1,111	\$33	\$33
3793 3793	174 175	1,369 1,111	\$41 \$33	\$41 \$33
3793	176	1,369	\$41	\$41
3793	177	1,098	\$33	\$33
3793	178	1,116	\$33	\$33
3793	179	1,245	\$37	\$37
3793	180	1,090	\$33	\$33
3793	181	1,245	\$37	\$37
3793	182	1,090	\$33	\$33
3793	183	1,115	\$33	\$33
3793	184	1,094	\$33	\$33
3793	185	1,111	\$33	\$33
3793	186	1,369	\$41	\$41
3793	187	1,111	\$33	\$33
3793	188	1,369	\$41	\$41
3793	189	1,098	\$33	\$33
3793	190	1,116	\$33	\$33
3793	191	1,245	\$37	\$37
3793	192	1,090	\$33	\$33
3793	193	1,245	\$37	\$37
3793	194	1,090	\$33	\$33
3793	195	1,115	\$33	\$33
3793 3793	196 197	1,094	\$33 \$33	\$33 \$33
3793	198	1,111	\$41	\$41
3793	199	1,111	\$33	\$33
3793	200	1,369	\$33 \$41	\$41
3793	201	1,098	\$33	\$33
3793	202	1,116	\$33	\$33
3793	203	1,245	\$37	\$37
3793	204	1,090	\$33	\$33
3793	205	1,245	\$37	\$37
3793	206	1,090	\$33	\$33
3793	207	1,115	\$33	\$33

		Square Feet of Living	Maximum Maintenance	Actual Maintenance
Block	Lot	Space	Special Tax	Special Tax
3793	208	1,094	\$33	\$33
3793	209	1,111	\$33	\$33
3793	210	1,369	\$41	\$41
3793	211	1,111	\$33	\$33
3793	212	1,369	\$41	\$41
3793	213	1,098	\$33	\$33
3793	214	1,116	\$33	\$33
3793	215	1,245	\$37	\$37
3793	216	1,090	\$33	\$33
3793	217	1,245	\$37	\$37
3793	218	1,090	\$33	\$33
3793	219	1,115	\$33	\$33
3793	220	1,094	\$33	\$33
3793	221	1,111	\$33	\$33
3793	222	1,369	\$41	\$41
3793	223	1,111	\$33	\$33
3793	224	1,369	\$41	\$41
3793	225	1,098	\$33	\$33
3793	226	1,116	\$33	\$33
3793	227	1,245	\$37	\$37
3793	228	1,090	\$33	\$33
3793	229	1,245	\$37	\$37
3793	230	1,090	\$33	\$33
3793	231	1,115	\$33	\$33
3793	232	1,094	\$33	\$33
3793	233	1,111	\$33	\$33
3793	234	1,369	\$41	\$41
3793	235	1,111	\$33	\$33
3793	236	1,369	\$41	\$41
3793	237	1,098	\$33	\$33
3793	238	1,116	\$33	\$33
3793	239	1,245	\$37	\$37
3793	240	1,090	\$33	\$33

Totals for Fiscal Year 2023-24:

\$209,105

\$209,105

Goodwin Consulting Group, Inc.

APPENDIX C Rate and Method of Apportionment of Special Taxes

APPENDIX A

RATE AND METHOD OF APPORTIONMENT OF SPECIAL TAX

Set forth below is the description of the rate and method of apportionment of the Special Tax in the Resolution of Formation approved by the voters on August 30, 1988.

The rate and method of apportionment of the authorized special tax is as follows:

The special taxes are apportioned to each parcel of land within Community Facilities District No. 1 (South Beach) based upon the proportion each parcel of land has to the total costs of the improvements and costs of issuance and costs of maintenance services. The maximum special taxes for each parcel are as follows for the following years (Services levy is for fiscal year 1989-90 only) and said total maximum amounts shall be increased by an amount of not to exceed one percent (1%) of each annual installment to pay for costs of collection and administration of said special taxes:

Maximum Special Tax ForFor Parcel/Lot	Maximum Special Tax For Capital Improvements Per Year	Maintenance Services For Fiscal Year 1989-90
3774/2	\$24,000	\$2,952
3773/5	107,000	10,250
3773/8	144,000	14,319
3773/9	126,000	12 <i>,77</i> 0
3789/25	47,000	3,522
3789/26	171,000	16,946
3793/1	50,000	3,118

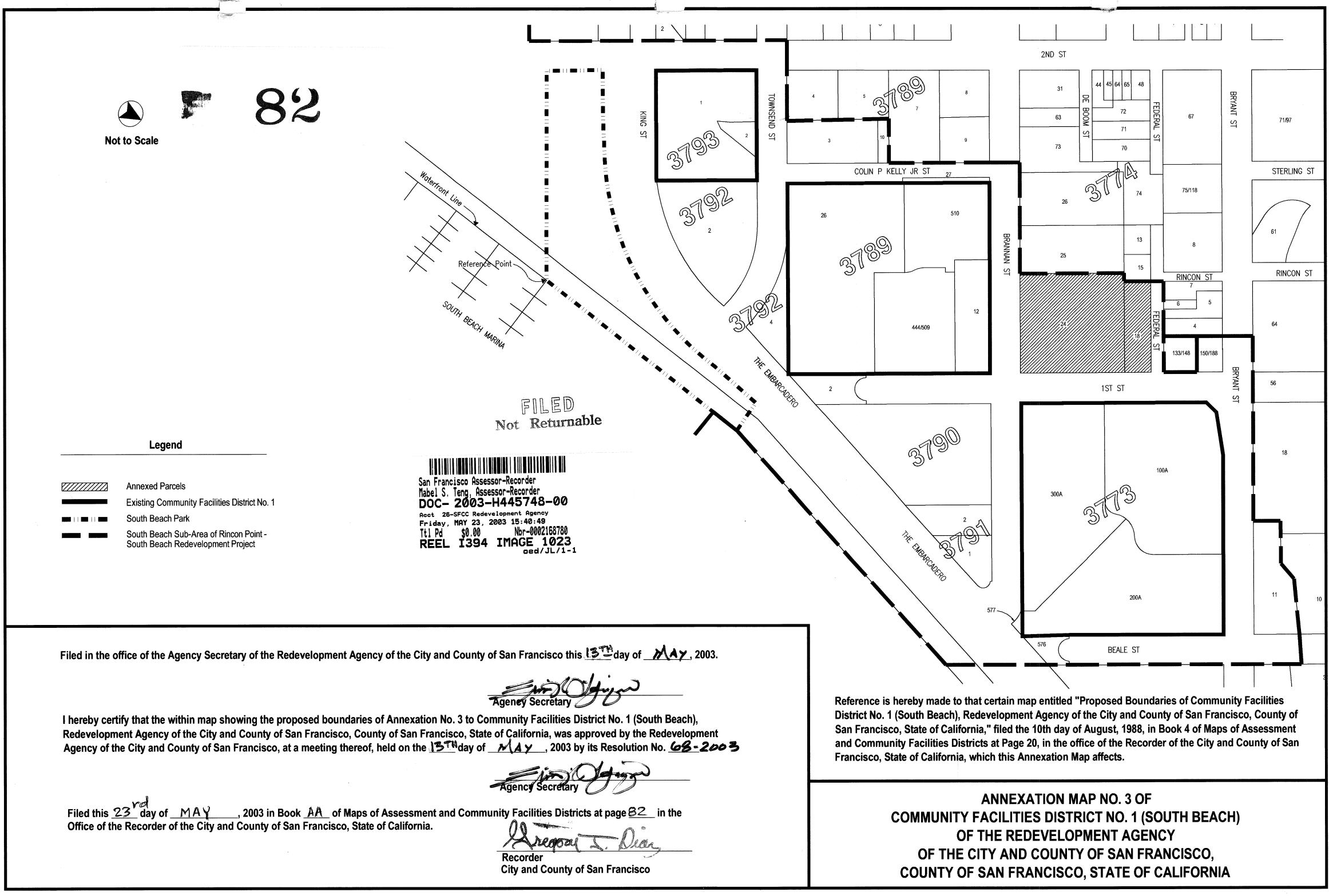
The Maximum Special Taxes for Capital Improvements are calculated to provide debt service upon special tax bonds in the principal amount of \$5,400,000 maturing over a period of 25 years at a rate of interest of 9% per annum.

The Maximum Special Tax for Maintenance services are estimated to total \$63,877 for the Fiscal Year 1989-90. Thereafter the taxes may be increased annually by the lesser of 5% per annum or the San Francisco/Oakland Consumer Price Index (all urban) for the twelve month period ending in April of each year.

In the event a parcel shown above is subdivided, combined or otherwise revised, the above special taxes shall be apportioned to the resulting parcel or parcels in the proportion to which the resulting parcel or parcels bear to the original parcel.

APPENDIX D

Boundary Map of Community Facilities District No. 1



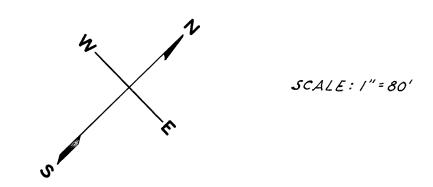
APPENDIX E

Assessor's Parcel Maps for Fiscal Year 2023-24

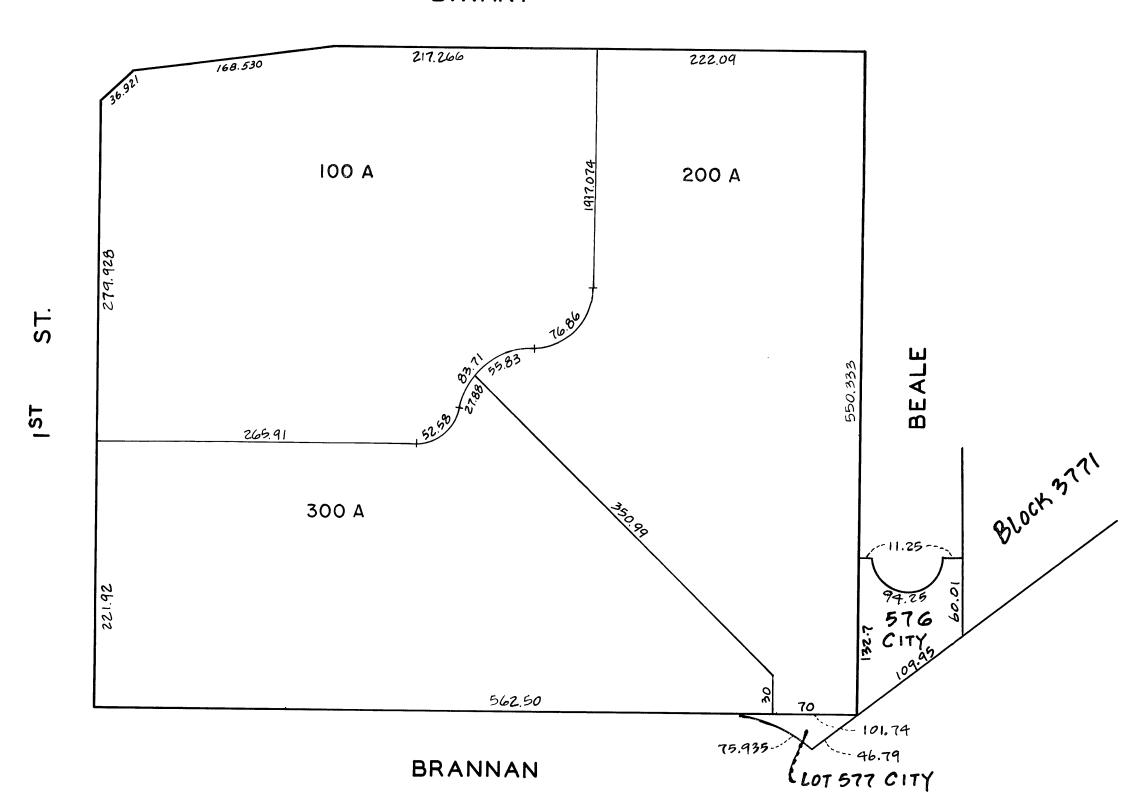
LOTS MERGED

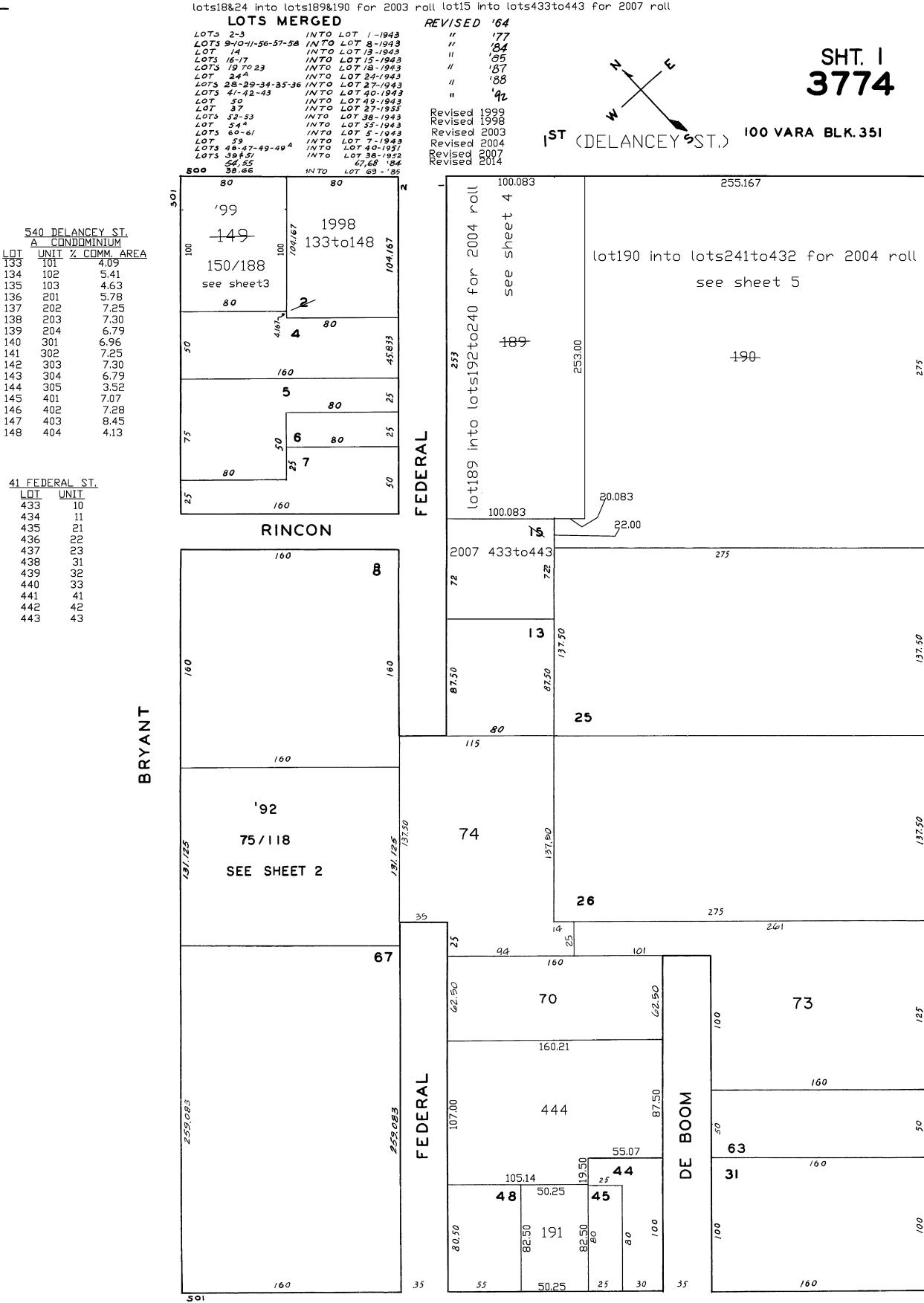
LOT / INTO LOT ST. 1953'

REVISED 1964 " '87 " '88 " '90



BRYANT





THE LOFTS 355 BRYANT STREET A CONDOMINIUM PROJECT

UNIT	LOT
101	75
102	.76
103	77
104	78
105	79
166	8 0
107	8 1
108	8 2
109	8 3
110	8 4
111	8 5
20†	8 6
202	8 7
203	8 8
204	8 9
205	90
206	91
207	92
208	⊶ 93
209	94
210	95
211	96
301	· 97
302	98
303	99
304	100
305	101
306	102
307	103
308	104
309	105
310	106
311	107
401	108
402	109
403	110
404	111
405	112
406	113
407	114
408	115
409	116
410	117
411	118

EACH UNIT SHALL HAVE AN

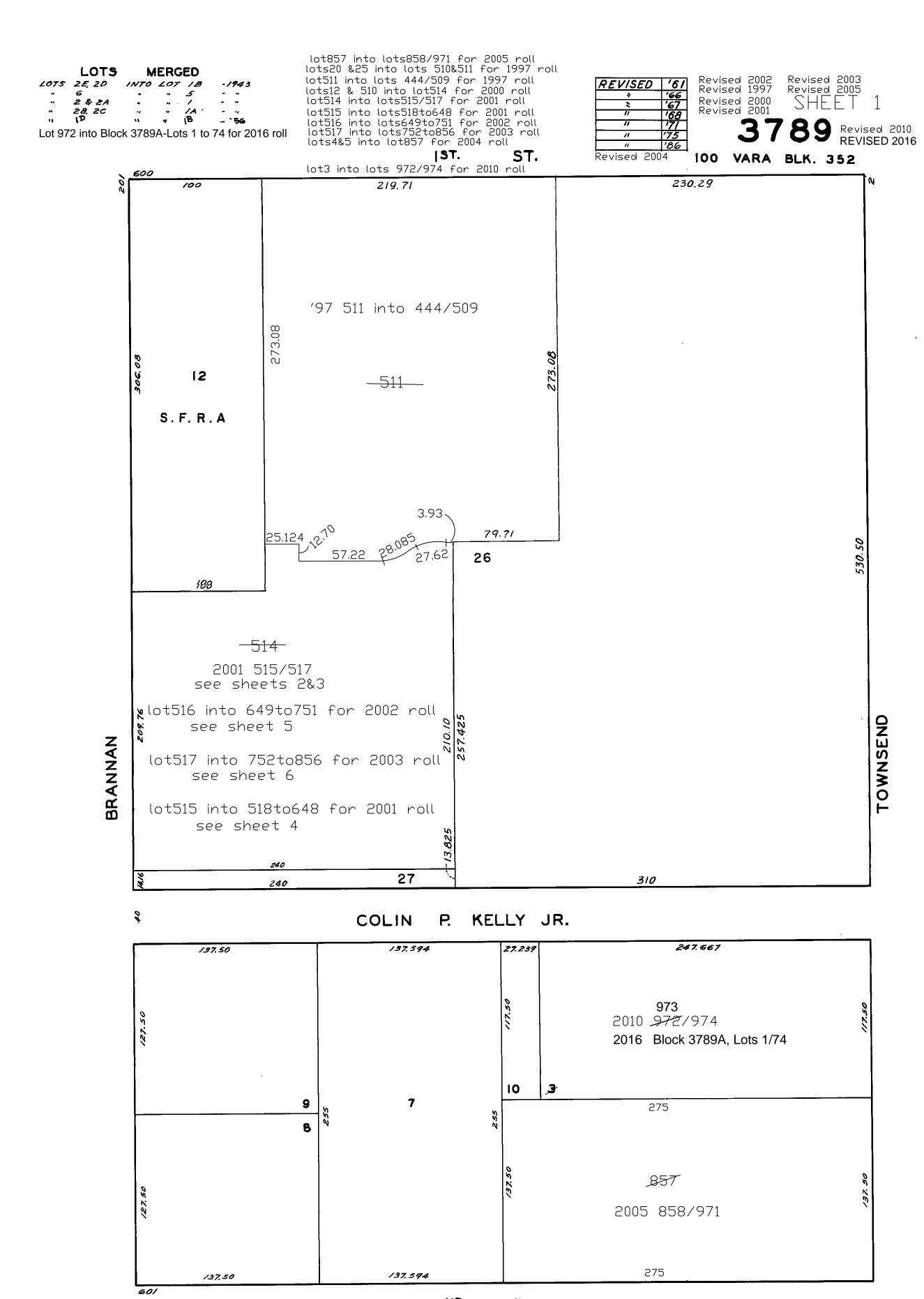
UNDIVIDED ONE FORTY-FOUR (1/44) INTEREST.

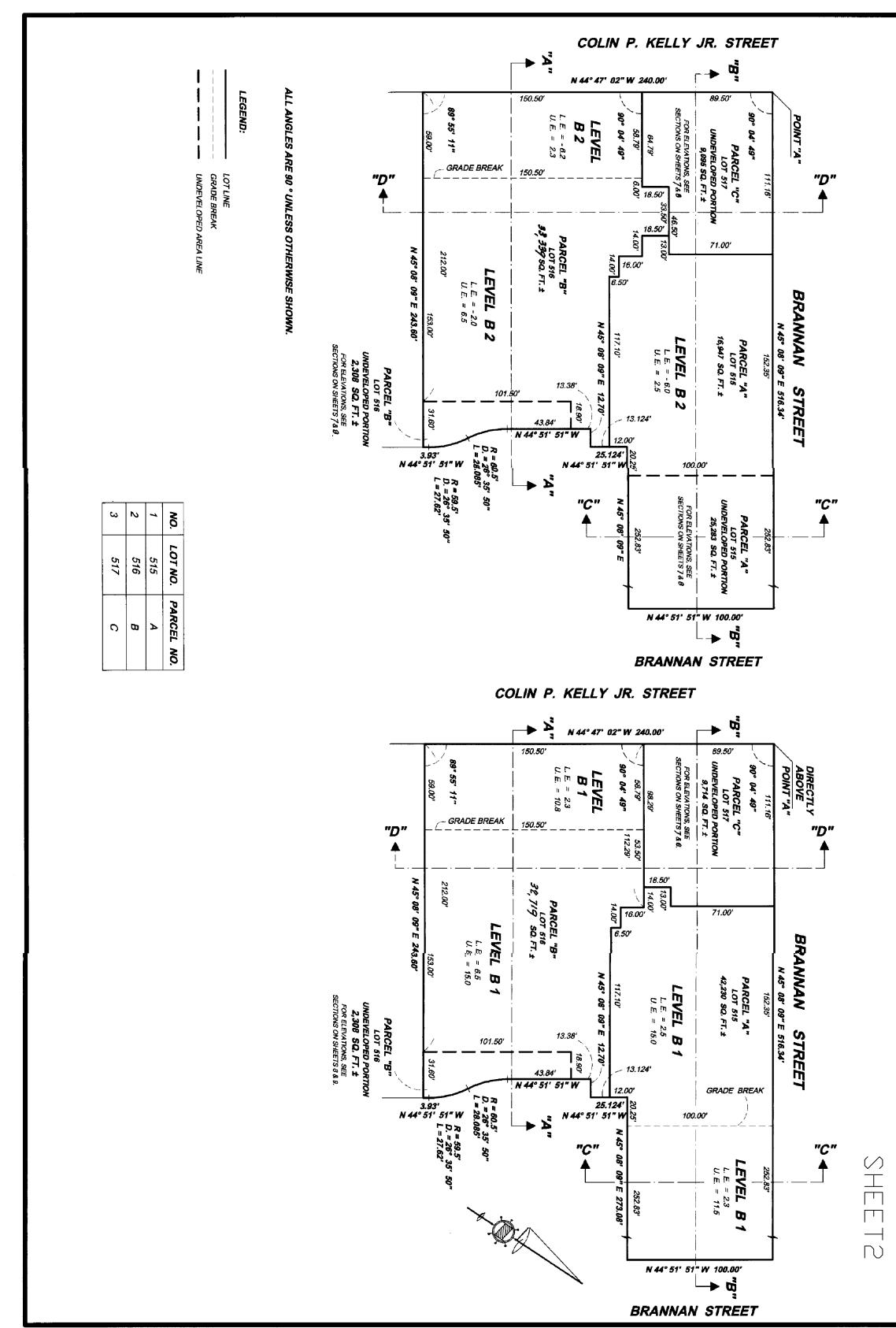
BLOCK 3774 SHEET 3

Revised 1999

30	1 RR	VANT	STREET
JU.	I DIN		

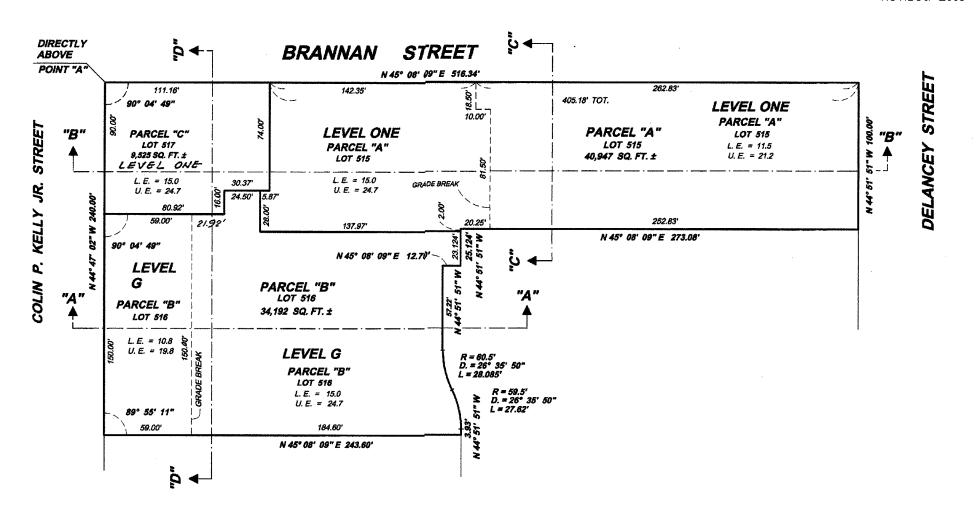
A CONDOMINIUM					
LOT	UNIT	% COMM. AREA			
150	D11	1,77			
151	D21	2.03			
152	D22	1.72			
153	D23	2.16			
154	D24	1.46			
155	D25	1.39			
156	D31	2.03			
157	D32	1.72			
158	D33	2.16			
159	D34	1.46			
160	D35	1.39			
161	101	2.81			
162	102	2.90			
163	103	3.07			
164	104	2.75			
165	201	2.81			
166	202	2.90			
167	203	3.07			
168	204	2.75			
169	301	2.81			
170	302	2.90			
171	303	3.07			
172	304	2.75			
173	401	2.81			
174	402	2.90			
175	403	3.07			
176	404	2.79			
177	501	2.81			
178	502	2.90			
179	503	3.07			
180	504	2.75			
181	601	2.81			
182	602	2.90			
183	603	3.07			
184	604	2.75			
185	701	2.81			
186	702	2.90			
187	703	3.07			

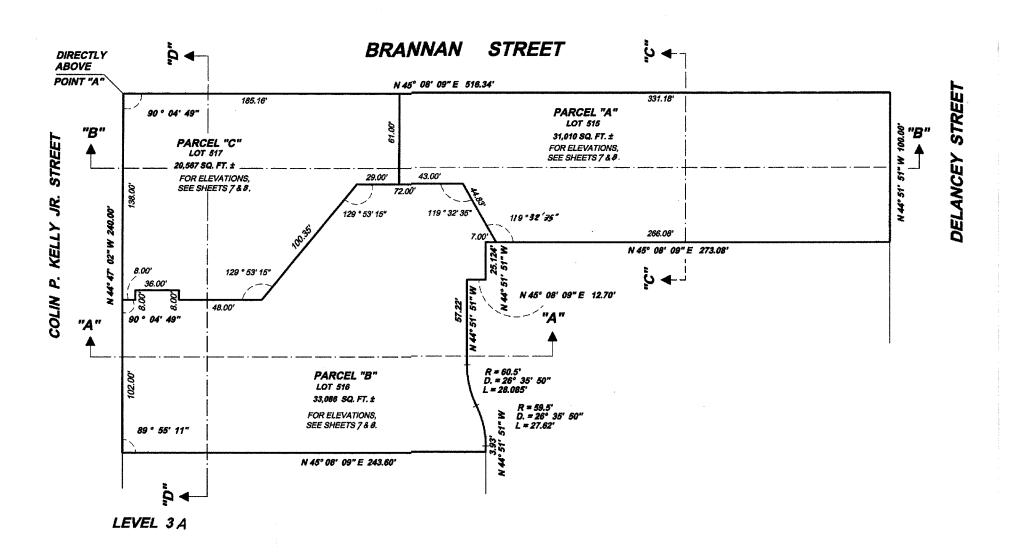


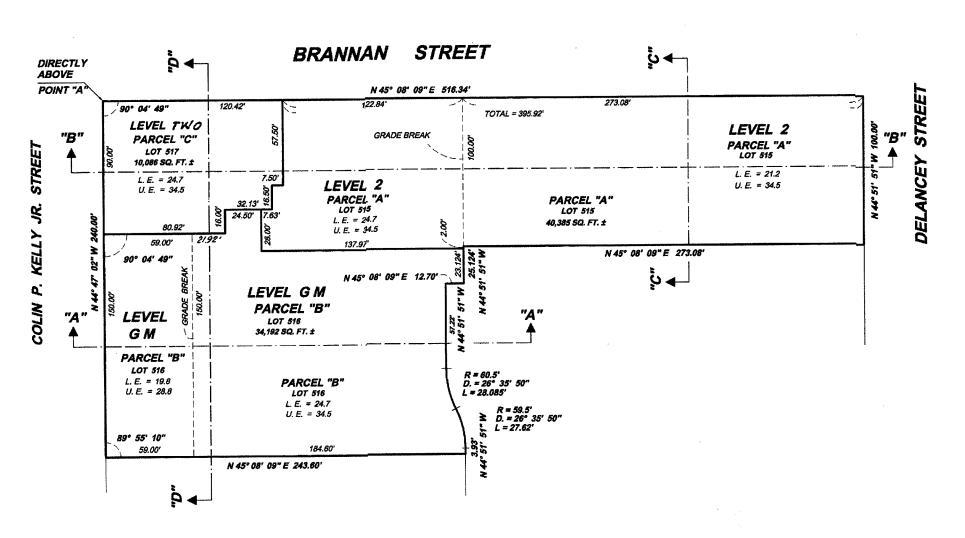


BL | CK 3789

Revised 2001







BLOCK3789 SHEET 4

Revised 2001

2001 Roll

219 BRANNAN STREET

LOT		%COMM AREA	LOT UNIT	%COMM AR
518 519	A	2.66	584 8B 585 8C	0.49 0.61
	1B	0.60	585 8C 586 8D	0.01
20 21	1C 1D	0.60 0.58	587 8H	0.75
21 22	1D 1E	0.35	588 8J	0.78
23	1F	0.86	589 8K	0.87
24	1G	0.71	590 9A	0.55
25	1H	0.61	591 9B	0.49
26	1J	0.56	592 9C	0.61
27	1K	0.70	593 9D	0.92
28	2B	0.72	594 9H	0.75
29	2C	0.64	595 9J	0.78
30	2D	0.82	596 9K	0.83
31	2E	0.32	597 10A	0.55
32	2F	0.90	598 10B	0.49
33	2G	1.15	599 10C	0.61
34	2H	0.82	600 10D	0.92
35	2 J	1.05	601 10H	0.75
36	3A	0.83	602 10J	0.78
37	3B	0.49	603 10K	0.88
538	3C	0.61	604 11A	0.55
539 540	3D	0.80	605 11B	0.49
540 541	3E 3F	0.32 0.90	606 11C	0.61
542	3G	1.15	607 11D	0.92
543	3H	0.82	608 11H	0.75
544	3J	1.05	609 11J	0.78
545	3K	1.10	610 11K	0.83
546	4A	0.83	611 12A 612 12B	0.55
547	4B	0.49	613 12C	0.49 0.61
548	4C	0.61	614 12D	0.01
549	4D	0.80	615 12H	0.75
550	4E	0.32	616 12J	0.78
551	4F	0.90	617 12K	0.88
552	4G	1.15	618 14A	0.55
553	4H	0.82	619 14B	0.49
554	4 J	0.78	620 14C	0.61
555	4K	0.87	621 14D	0.92
556	5A	0.83	622 14H	0.75
557	5B	0.49	623 14J	0.78
558	5C	0.61	624 14K	0.83
559	5D	0.80	625 15A	0.55
560	5E	0.76	626 15B	0.49
61	5G	0.89	627 15C	0.61
662	5H	0.56	628 15D	0.92
663 664	5J 5K	0.78 0.87	629 15H 630 15J	0.75
665	6A	0.83	630 15J 631 15K	0.78 0.88
666	6B	0.49	632 16A	0.55
67	6C	0.61	633 16B	0.49
68	6D	0.80	634 16C	0.49
69	6E	0.76	635 16D	0.92
70	6 G	0.89	636 16H	0.75
71	6H	0.56	637 16J	0.78
72	6J	0.78	638 16K	0.83
73	6 K	0.87	639 17A	1.10
74	7A	0.83	640 17D	1.36
75	7B	0.49	641 17H	0.95
76	7C	0.61	642 17J	0.78
77	7D	0.80	643 17K	0.78
78	7E	0.76	644 18A	1.10
79	7G	0.89	645 18D	1.36
80	7H	0.56	646 18H	0.95
81	7J	0.78	647 18J	0.78
882	7K	0.82	648 18K	0.87

Block 3789 Sheet 5

Revised 2002

229 BRANNAN ST. A CONDOMINIUM

LOT	T UNI	T %COMM AREA	<u>LOT</u>	UNIT %COMM AR	<u>ul</u> A
649	2A	1.01	700	9D 0.89	
650	2B	0.63	701	9E 0.80	
651	2C	0.79	702	9G 1.14	
652	2 D	0.89	703	9J 1.06	
653	2E	0.79	704	10A 1.24	
654	2G	0.67	705	10C 1.04	
655	2H	0.73	706	10D 0.89	
656	2J	0.65	707	10E 0.80	
657	3A	1.12	708	10G 1.14	
658	3C	1.04	709	10J 1.06	
659	3D	0.89		11A 1.24	
660	3E	0.78		11C 1.04	
661	3G	0.66		11D 0.89	
662	3H	0.74		11E 0.80	
663	3 J	1.19		11G 1.14	
664	4A	1.12		11J 1.06	
665	4C	1.04		12A 1.24	
666	4D	0.89		12C 1.04	
667	4E	0.80		12D 0.89	
668	4 G	0.66		12E 0.80	
669	4H	0.73		12G 1.14	
570	4 J	1.19		12J 1.06	
571	5A	1.12		14A 1.24	
572	5C	1.04		14C 1.04	
673	5D	0.89		14D 0.89	
574	5E	0.80		14E 0.80	
575	5G	0.66		1.14	
576	5H	0.73		14J 1.06	
577	5 J	1.19		15A 1.24	
578	6A	1.12		1.04	
579	6C	1.04		5D 0.89	
680	6D	0.89		.5E 0.80	
81	6E	0.80		.5G 1.14	
82	6G	0.66		5J 1.06	
83	6H	0.73		6A 1.24	
84	6 J	1.19		6C 1.04	
85	7A	1.12		6D 0.89	
86	7C	1.04		6E 0.80	
87	7D	0.89		6G 1.14	
88	7E	0.80	739 16	2.00	
89	7G	0.66		'A 1.24	
90	7H	0.73	741 17	X+U-T	
91	7 J	1.19	742 17	0.07	
92	8A	1.24	743 17	0.00	
93	8C	1.04	744 17	I-1I	
94	8D	0.89	745 17	1.00	
95	8E	0.80	746 18.	A 1.24	
96	8G	1.14	747 186	C 1.04	
97	8 J	1.06	748 181	0.07	
98	9 A	1.24	749 181	0.00	
99	9C	1.04	750 180	T-0.T.T	
			751 18J	1.06	

Block 3789 Sheet 6

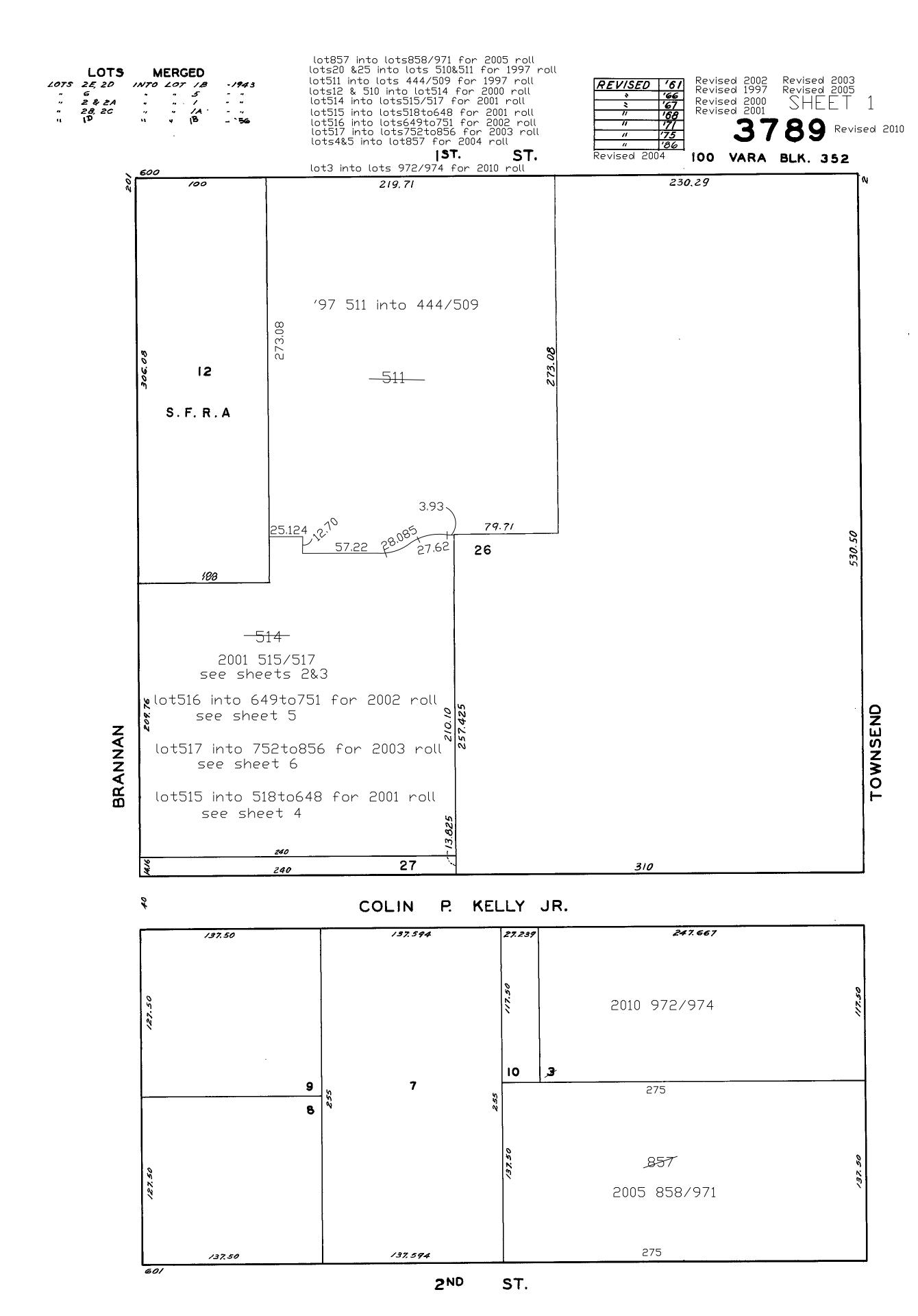
THE BRANNAN TOWER "C" 239 BRANNAN STREET A CONDOMINIUM


Block3789 Lot517 into lots752to856 for 2003 roll

LOT	UNIT	% COMM. AREA
752	1	1.22
753	2	1.66
754	2A	0.87
755	2B	0.58
756	2 C	0.75
757	2D	0.88
758	2 E	0.85
759	2G	0.66
760	2H	0.66
761	2 J	0.63
762	3A	0.96
763	3C	0.99
764	3D	0.88
765	3E	0.85
766	3G	0.68
767	3H	0.73
768	3 J	1.14
769	4A	0.96
770	4C	0.99
771	4D	0.88
772	4E	0.85
773	4G	0.68
774	4H	0.73
775	4 J	1.14
776	5A	0.96
777	5C	0.99
778	5D	0.88
779	5E	0.85
780	5 G	0.68
781	5H	0.73
782	5.I	1.14
783	6A	0.96
784	6C	0.99
785	6D	0.88
786	6E	0.85
787	6G	0.68
788	6H	0.73
789	6 J	1.14
790	7A	0.96
791	7 C	0.99
792	7D	0.88
793	7E	0.85
794	7 G	0.68
795	7H	0.73
796	7.J	1.14
797	8A	1.12
798	8C	0.99
799	8D	0.88
800	8E	0.85
801	8G	1.13
802	8J	1.04
803	9A	1.12
804	9C	1.12 0.99
805	9D	
003	DE DE	0.88

LO	r Unit	% COMM. AREA
80′	7 9 G	1.13
808	8 9J	1.04
809	9 10A	1.12
810		0.99
811		0.88
812		0.85
813		1.13
814	0	1.04
815		1.12
816		0.99
817		0.88
818		0.85
819		1.13
820 821	•	1.04
822	12A 12C	1.12
823	12C 12D	0.99
824		0.88
825		0.85
826	12G 12J	1.13 1.04
827	14A	1.12
828	14C	0.99
829	14D	0.88
830	14E	0.85
831	14G	1.13
832	14J	1.04
833	15A	1.12
834	15C	0.99
835	15D	0.88
836	15E	0.85
837	15G	1.13
838	15J	1.04
839	16A	1.12
840	16C	0.99
841	16D	0.88
842	16E	0.85
843 844	16G	1.13
845	16J	1.04
846	17A 17C	1.12
847	17C 17D	0.99
848	17E	0.88 0.85
849	17G	1.13
850	17.J	1.13 1.04
851	18A	1.11
852	18C	0.99
853	18D	0.88
854	18E	0.85
855	18G	1.13
856	18J	1.04
		-


LOTS
2075 2E, 20
2 & 2A
28, 2C MERGED '61 '66 '67 '68 '71 '75 '86 REVISED -1943 3789 ST. IST. VARA BLK. 352 100 600 230.29 219.71 100 12 S. F. R. A 79.71 26 188 TOWNSEND BRANNAN 240 27 310 240 COLIN P. KELLY JR. 247.667 137.594 27.239 137.50 3 10 7 137.594 137.50 601







BL | CK 3789

Revised 2001







BLOCK3789 SHEET 4

Revised 2001

2001 Roll

219 BRANNAN STREET

LOT		%COMM AREA	LOT UNIT	%COMM AR
18	A	2.66	584 8B 585 8C	0.49 0.61
19	1B	0.60	585 8C 586 8D	0.01
20 21	1C 1D	0.60 0.58	587 8H	0.75
21 22	1D 1E	0.35	588 8J	0.78
23	1F	0.86	589 8K	0.87
24	1 G	0.71	590 9A	0.55
25	1H	0.61	591 9B	0.49
26	1J	0.56	592 9C	0.61
27	1K	0.70	593 9D	0.92
28	2B	0.72	594 9H	0.75
29	2C	0.64	595 9J	0.78
30	2D	0.82	596 9K	0.83
31	2E	0.32	597 10A	0.55
532	2F	0.90	598 10B	0.49
533	2G	1.15	599 10C	0.61
534	2H	0.82	600 10D	0.92
535	2 J	1.05	601 10H	0.75
536	3A	0.83	602 10J	0.78
537	3B	0.49	603 10K	0.88
38	3C	0.61	604 11A	0.55
539 540	3D 3E	0.80	605 11B	0.49
540 541	3E 3F	0.32 0.90	606 11C	0.61
542	3G	1.15	607 11D	0.92
543	3H	0.82	608 11H	0.75
544	3J	1.05	609 11J	0.78
545	3K	1.10	610 11K	0.83
546	4A	0.83	611 12A 612 12B	0.55
547	4B	0.49	612 12B 613 12C	0.49 0.61
548	4C	0.61	614 12D	0.92
549	4 D	0.80	615 12H	0.75
550	4E	0.32	616 12J	0.78
551	4F	0.90	617 12K	0.88
552	4G	1.15	618 14A	0.55
553	4H	0.82	619 14B	0.49
554	4 J	0.78	620 14C	0.61
555	4K	0.87	621 14D	0.92
556	5A	0.83	622 14H	0.75
557	5B	0.49	623 14J	0.78
558	5C	0.61	624 14K	0.83
559	5D	0.80	625 15A	0.55
560	5E	0.76	626 15B	0.49
61	5G	0.89	627 15C	0.61
62	5H	0.56	628 15D	0.92
663 664	5J 5K	0.78 0.87	629 15H 630 15J	0.75
665	6A	0.83	630 15J 631 15K	0.78 0.88
666	6B	0.49	632 16A	0.55
67	6C	0.61	633 16B	0.33
68	6D	0.80	634 16C	0.49
69	6E	0.76	635 16D	0.92
70	6 G	0.89	636 16H	0.75
71	6H	0.56	637 16J	0.78
72	6J	0.78	638 16K	0.83
73	6 K	0.87	639 17A	1.10
74	7A	0.83	640 17D	1.36
75	7B	0.49	641 17H	0.95
76	7C	0.61	642 17J	0.78
77	7D	0.80	643 17K	0.78
78	7E	0.76	644 18A	1.10
79	7G	0.89	645 18D	1.36
80	7H	0.56	646 18H	0.95
81	7J	0.78	647 18J	0.78
82	7K	0.82	648 18K	0.87

Block 3789 Sheet 5

Revised 2002

229 BRANNAN ST. A CONDOMINIUM

LOT	T UNI	T %COMM AREA	*** **********************************	UNIT %COMM AR	<u>ul</u> A
649	2A	1.01	700	9D 0.89	
650	2B	0.63	701	9E 0.80	
651	2C	0.79	702	9G 1.14	
652	2 D	0.89	703	9J 1.06	
653	2E	0.79	704	10A 1.24	
654	2G	0.67		10C 1.04	
655	2H	0.73		10D 0.89	
656	2J	0.65		10E 0.80	
657	3A	1.12		10G 1.14	
658	3C	1.04		10J 1.06	
659	3D	0.89		11A 1.24	
660	3E	0.78		11C 1.04	
661	3G	0.66		11D 0.89	
662	3H	0.74		11E 0.80	
663	3 J	1.19		11G 1.14	
664	4A	1.12		11J 1.06	
665	4C	1.04		12A 1.24	
666	4D	0.89		12C 1.04	
667	4E	0.80		12D 0.89	
668	4 G	0.66		12E 0.80	
669	4H	0.73		12G 1.14	
570	4 J	1.19		12J 1.06	
671	5A	1.12		14A 1.24	
572	5C	1.04		1.04	
673	5D	0.89		4D 0.89	
574	5E	0.80		4E 0.80	
575	5G	0.66		4G 1.14	
576	5H	0.73		4J 1.06	
77	5 J	1.19		5A 1.24	
578	6A	1.12		5C 1.04	
79	6C	1.04		5D 0.89	
680	6D	0.89		5E 0.80	
81	6E	0.80		5G 1.14	
82	6G	0.66		5J 1.06	
83	6H	0.73		6A 1.24	
84	6 J	1.19		6C 1.04	
85	7A	1.12		6D 0.89	
86	7C	1.04	—	6E 0.80	
87	7D	0.89		6G 1.14	
88	7E	0.80	739 16	2.00	
89	7G	0.66	740 17	1.47	
90	7H	0.73	741 17	X+U-T	
91	7 J	1.19	742 17	0107	
92	8A	1.24	743 17	0.00	
93	8C	1.04	744 170	4.47	
94	8D	0.89	745 17.	1.00	
95	8E	0.80	746 18	A 1.24	
96	8G	1.14	747 186	C 1.04	
97	8 J	1.06	748 181	0.07	
98	9 A	1.24	749 18I	V•00	
99	9C	1.04	750 180	G 1.14	
			751 18 J	1.06	

Block 3789 Sheet 6

THE BRANNAN TOWER "C" 239 BRANNAN STREET A CONDOMINIUM

Block3789 Lot517 into lots752to856 for 2003 roll

LOT	UNIT	% COMM. AREA
752	1	1.22
753	2	1.66
754	2A	0.87
755	2B	0.58
756	2 C	0.75
757	2 D	0.88
758	2 E	0.85
759	2G	0.66
760	2H	0.66
761	2 J	0.63
762	3A	0.96
763	3C	0.99
764	3D	0.88
765	3E	0.85
766	3G	0.68
767	3H	0.73
768	3 J	1.14
769	4A	0.96
770	4C	0.99
771	4D	0.88
772	4E	0.85
773	4G	0.68
774	4H	0.73
775	4 J	1.14
776	5A	0.96
777	5C	0.99
778	5D	0.88
779	5E	0.85
780	5 G	0.68
781	5H	0.73
782	5.I	1.14
783	6A	0.96
784	6C	0.99
785	6D	0.88
786	6E	0.85
787	6 G	0.68
788	6H	0.73
789	6J	1.14
790	7 A	0.96
791	7 C	0.99
792	7D	0.88
793	7E	0.85
794	7 G	0.68
795	7H	0.73
796	7.J	1.14
797	8A	1.12
798	8C	0.99
799	8D	0.88
800	8E	0.85
801	8G	1.13
802	8J	1.04
803	9A	1.12
804	9C	0.99
805	9D	0.88
005	OT:	v. 00

LO	r Unit	% COMM. AREA
80′	7 9 G	1.13
808	8 9J	1.04
809	9 10A	1.12
810		0.99
811		0.88
812		0.85
813		1.13
814	0	1.04
815		1.12
816		0.99
817		0.88
818		0.85
819		1.13
820 821	•	1.04
822	12A 12C	1.12
823	12C 12D	0.99
824		0.88
825		0.85
826	12G 12J	1.13 1.04
827	14A	1.12
828	14C	0.99
829	14D	0.88
830	14E	0.85
831	14G	1.13
832	14J	1.04
833	15A	1.12
834	15C	0.99
835	15D	0.88
836	15E	0.85
837	15G	1.13
838	15J	1.04
839	16A	1.12
840	16C	0.99
841	16D	0.88
842	16E	0.85
843 844	16G	1.13
845	16J	1.04
846	17A 17C	1.12
847	17C 17D	0.99
848	17E	0.88 0.85
849	17G	1.13
850	17.J	1.13 1.04
851	18A	1.11
852	18C	0.99
853	18D	0.88
854	18E	0.85
855	18G	1.13
856	18J	1.04
		-

Lot 3 merged into Lot 1. "1943"

Block3792Lot3&Block3793Lots1&2 into Block3793Lot4 for 2001 roll

Revised 2001

